



### **Location Map**

25A & 25B Barbara Street, 36A & 36C Harris Street and 11 & 11A Kenyon Street FAIRFIELD







# **Location Map**

#### 64, 64A & 64B Bareena Street CABRAMATTA







# **Location Map**

#### **28 Beelar Street CANLEY HEIGHTS**





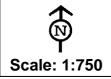


### **Location Map**

Part of 25 Canley Vale Road and & 25D Canley Vale Road CANLEY VALE



Subject site: Reclassification Community to Operational



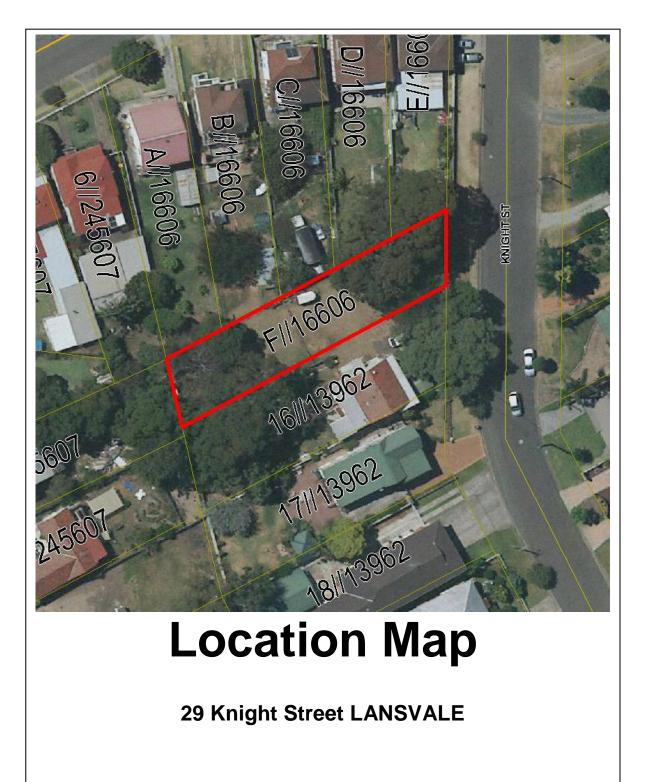


## **Location Map**

#### 2A Hartog Avenue FAIRFIELD WEST













## **Location Map**

#### **11A Landon Street VILLAWOOD**



Subject site: Confirmation as Operational



Scale: 1:500



# **Location Map**

#### **50A Marlborough Street FAIRFIELD HEIGHTS**









# **Location Map**

#### **1 Pevensey Street CANLEY VALE**



Subject site: Confirmation as Operational



Scale: 1:500



# **Location Map**


#### **146 Polding Street FAIRFIELD HEIGHTS**



Subject site: Confirmation as Operational



Scale: 1:500



## **Location Map**

#### 21 Railway Parade FAIRFIELD







# **Location Map**

#### 295 Victoria Street WETHERILL PARK







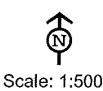


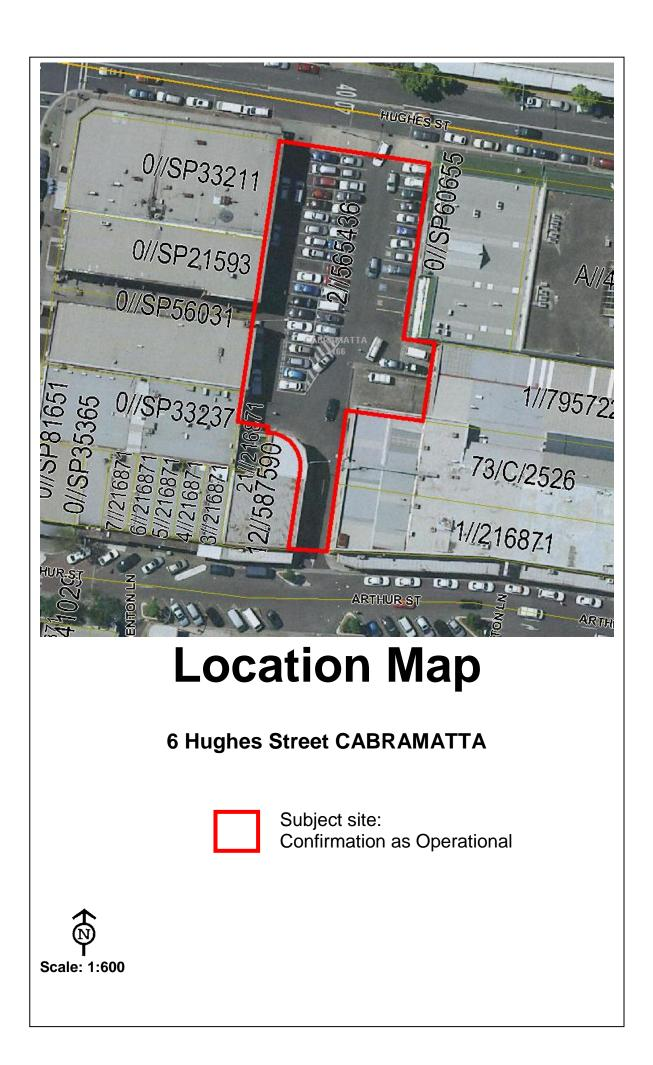


## **Location Map**

#### **17-19 York Street FAIRFIELD**









# **Location Map**

#### 68 Fitzgerald Avenue EDENSOR PARK



Subject site: Reclassification Community to Operational

